





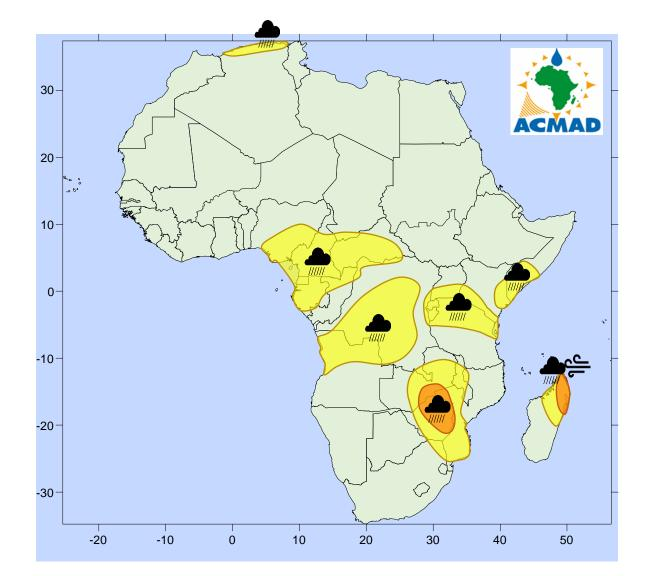




African Centre of

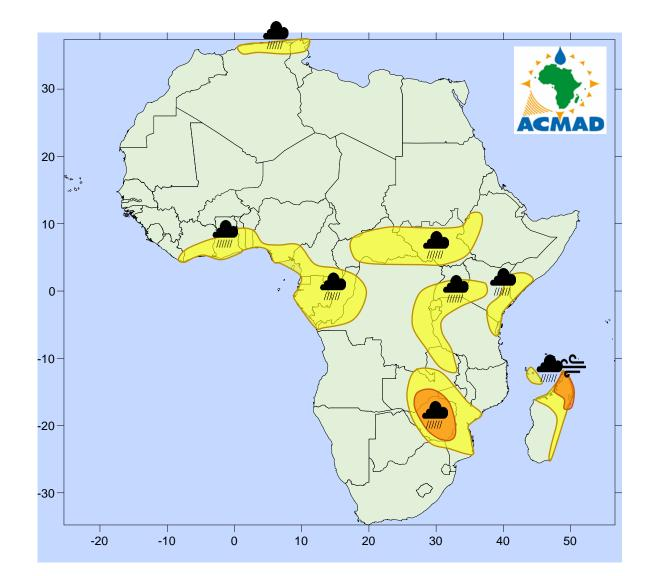
- **Meteorological Applications for**
 - **Development (ACMAD)**
- Continental Multi-Hazard & Advisory Bulletin

Issued on: April 19th, 2022 Validity period: April 20th to 24th, 2022



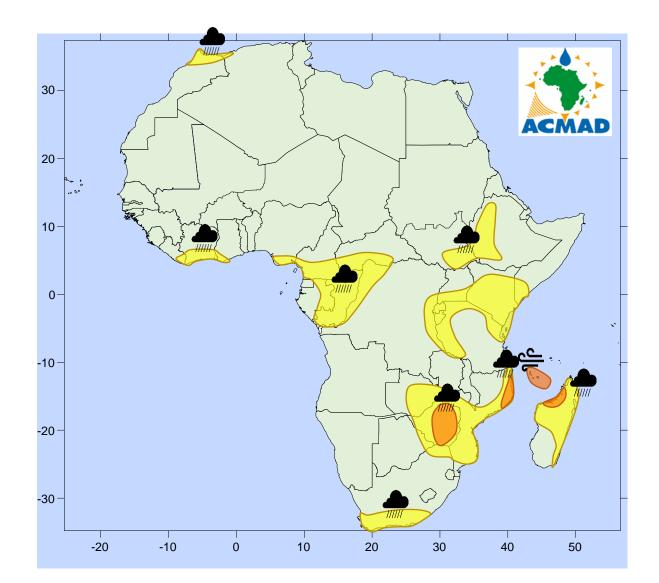
////// Rain	لکے Wind Dust		Meningitis
Very heavy	Very strong	Very heavy	Very likely
>100mm	>80kmh ⁻¹	>1000µg m ⁻³	
Heavy	Strong	Неаvy	Likely
50-100mm	>65kmh ⁻¹	>600µg m ⁻³	
Moderate	Moderate	Moderate Less lil	
10 - 49mm	>50kmh ⁻¹	>400µg m ⁻³	
Light	Light	Light	
1 - 10mm	<50kmh ⁻¹	<200µg m ⁻³	





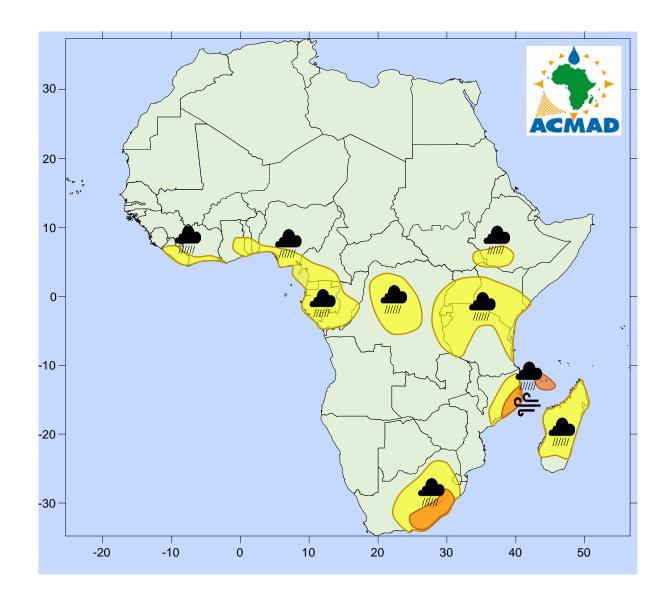
////// Rain	ل Wind	Dust	Meningitis	
Very heavy	Very strong	Very heavy	Very likely	
>100mm	>80kmh ⁻¹	>1000µg m ⁻³		
Heavy	Strong	Неаvy	Likely	
50-100mm	>65kmh ⁻¹	>600µg m ⁻³		
Moderate	Moderate	Moderate	Less likely	
10 - 49mm	>50kmh ⁻¹	>400µg m ⁻³		
Light	Light	Light		
1 - 10mm	<50kmh ⁻¹	<200µg m ⁻³		





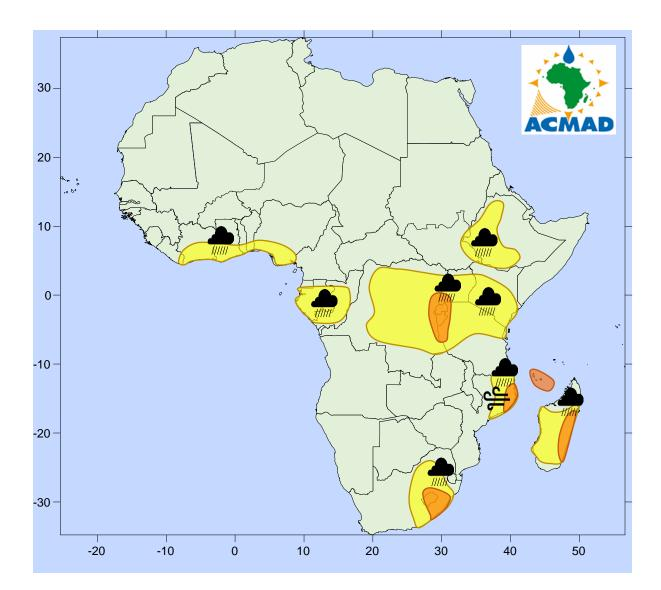
////// Rain	ل Wind	Dust	Meningitis
Very heavy	Very strong	Very heavy	Very likely
>100mm	>80kmh ⁻¹	>1000µg m ⁻³	
Heavy	Strong	Неаvy	Likely
50-100mm	>65kmh ⁻¹	>600µg m ⁻³	
Moderate	Moderate	Moderate	Less likely
10 - 49mm	>50kmh ⁻¹	>400µg m ⁻³	
Light	Light	Light	
1 - 10mm	<50kmh ⁻¹	<200µg m ⁻³	





////// Rain	ل Wind	Dust	Meningitis
Very heavy >100mm			Very likely
Heavy	Strong	Неаvy	Likely
50-100mm	>65kmh ⁻¹	>600µg m ⁻³	
Moderate	Moderate	Moderate	Less likely
10 - 49mm	>50kmh ⁻¹	>400µg m ⁻³	
Light	Light	Light	
1 - 10mm	<50kmh ⁻¹	<200µg m ⁻³	





////// Rain	ل Wind	Dust	Meningitis
Very heavy	Very strong	Very heavy	Very likely
>100mm	>80kmh ⁻¹	>1000µg m ⁻³	
Heavy	Strong	Неаvy	Likely
50-100mm	>65kmh ⁻¹	>600µg m ⁻³	
Moderate	Moderate	Moderate Less li	
10 - 49mm	>50kmh ⁻¹	>400µg m ⁻³	
Light	Light	Light	
1 - 10mm	<50kmh ⁻¹	<200µg m ⁻³	





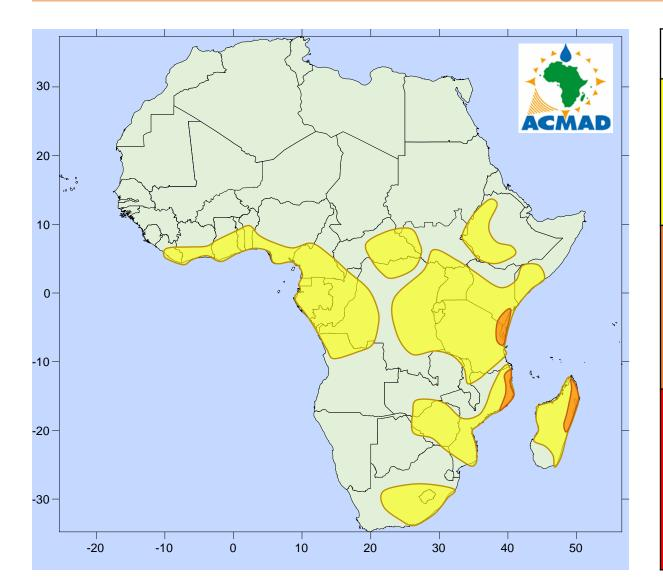
VIGILANCE MAP AND POLICY BRIEF FOR HEAVY RAINFALL AND STRONG WINDS



Valid From April 20 to 24, 2022

Issued on April 19, 2022

HIGHLIGHT: Heavy precipitations accompanied by strong winds are expected in Kenya, Tanzania, Mozambique and Madagascar.



Phenomenon	Hazard	Potentials Impacts	Measures / Advices
In next 5 days accumulated rainfall (50- 100mm) is likely,	Moderate rainfall, flash flood, riverine flooding, landslides, soil erosion and lightning likely	Displacements of people due to floods, outbreak of water borne diseases, damage of infrastructures (roads, bridges,)	DRM authorities to keep informed about the development of the meteorological situation and raise awareness, taking action is more likely, the situation needs to be monitored closely with NHMSs
In next 5 days accumulated rainfall (100 – 150mm) is very likely,	Heavy rainfall, flash flood, riverine flooding, landslides, soil erosion and lightning, strong winds,	Displacements of people due to floods, outbreak of water borne diseases, damage of infrastructures (roads, bridges,)	Update Flood contingency plans, Improve water management in reservoirs and dams, DRM authorities be ready to take adequate actions, DRM to be continuously in touch with NHMSs to be informed of the detailed expected meteorological conditions.
In next 5 days accumulated rainfall (>150mm) is very likely,	Extreme precipitation, flash flood, riverine flooding, landslides, soil erosion and lightning, strong winds, severe thunderstorms	Loss of lives, Injuries, Displacements of people due to floods, outbreak of water borne diseases, damage of infrastructures (roads, bridges,)	Activate flood contingency plans, DRM authorities to be ready to take adequate actions (be prepared for emergency response and search & rescue operations as needed), Improve water management in reservoirs and dams, be in close touch with NHMSs for more details and identification of vulnerable areas.



VIGILANCE MAP FOR MENINGITIS OUTBREAK

22 - 28 April 2022

Issued on 14 April 2022



Phenomenon:

- Dust concentration between 150 to 400µg/m3
- Relative humidity between 20 & 40%
- Temperature above 27oC

Hazards:

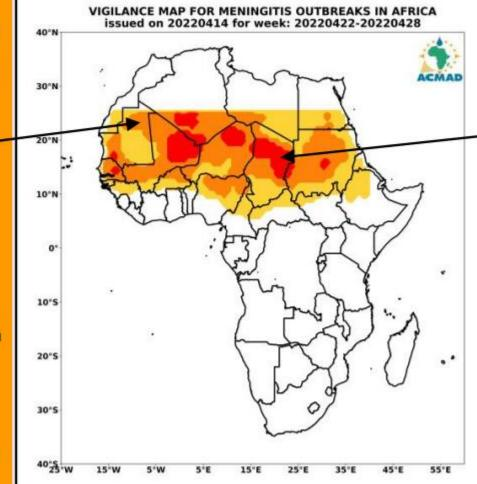
Emergence of Meningitis cases very likely

Potentials Impacts:

Loss of life, pressure on the health system

Measures/Advisories:

Activation of surveillance systems at regional and national levels



Phenomenon:

- Dust Concentration at least
 - 400µg/m3 and above
- Relative humidity less than 20%
- Temperature above 30oC

Hazards:

Emergence of Meningitis cases very likely and epidemic status possible

Potentials Impacts:

Loss of life, increased pressure on the health system

Measures/Advisories:

Strengthen meningitis surveillance systems at both regional and national levels