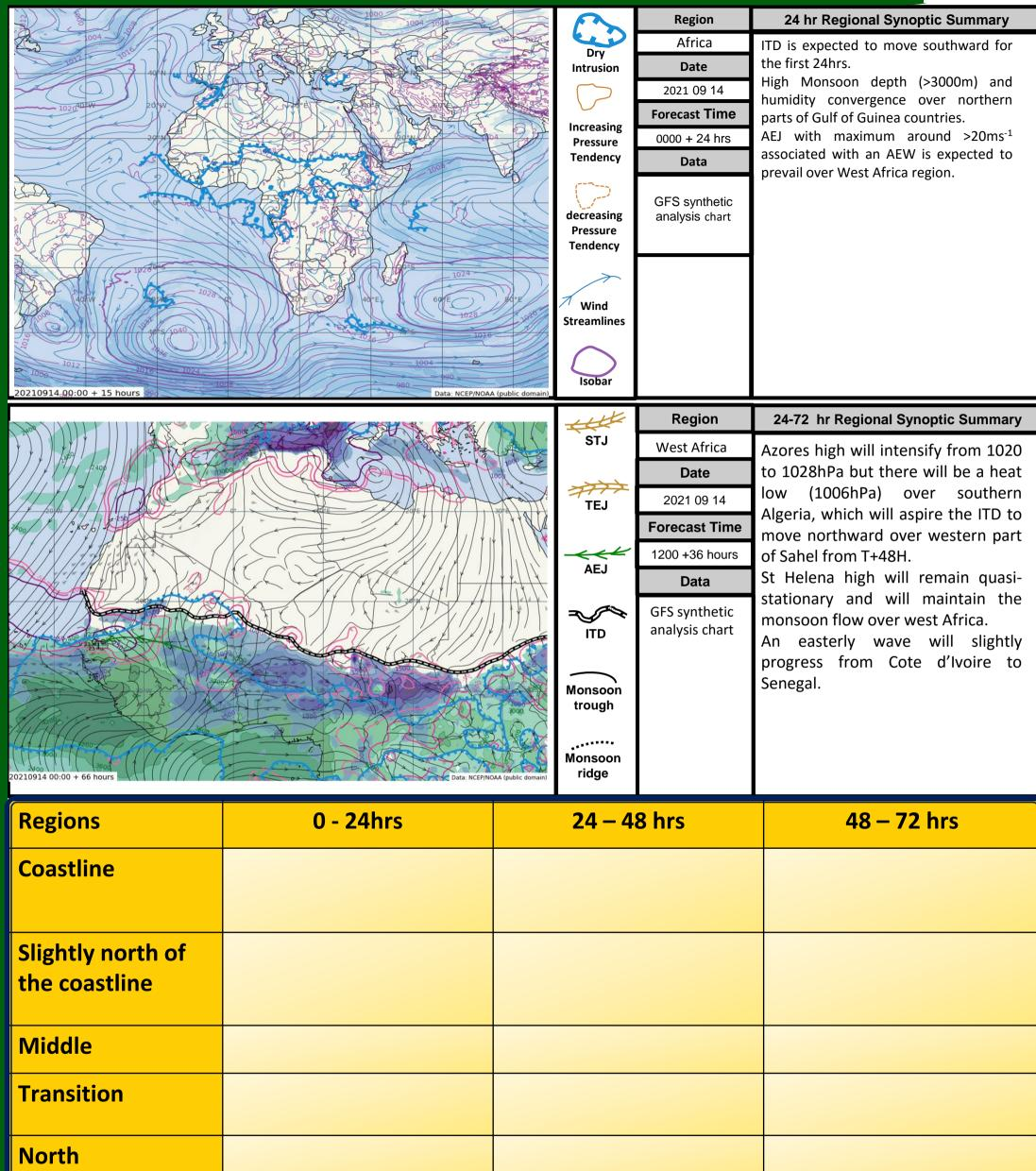
GCRF African SWIFT - Science for Weather Information and Forecasting Techniques

Synoptic weather Forecast sheet - ACMAD







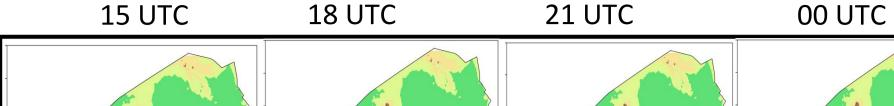
Summary of 72-hour forecast

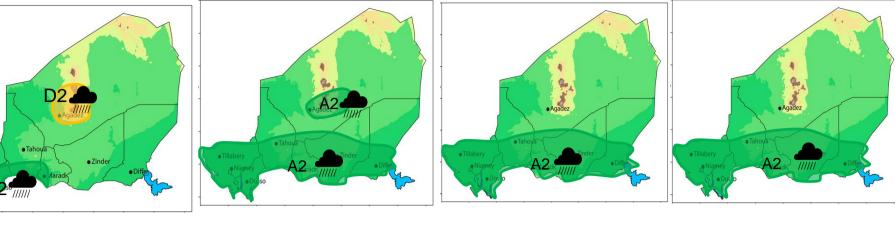


GCRF African SWIFT - Science for Weather Information and Forecasting Techniques

High impact weather Forecast sheet - Niger

2021 09 14 1200 UTC





Region Niger **Date** 2021 09 14 Time 1200 + 24 hrs **Data** SEVIRI 10.8 µm NWCSAF - CRR **NWCSAF - RDT**

		Very low	Low	Medium	High	Very High
Likelihood	Very low	A1	A2	A3	A4	A5
	Low	B1	B2	В3	B4	B5
	Medium	C1	C2	C3	C4	C5
	High	D1	D2	D3	D4	D5
	Very high	E1	E2	E3	E4	E5
		Weather Forecasting Risk Table				

Be Prepared Be aware Low risk

Rain

Forecast Risk Be aware **Be Prepared Take Action**

Impact

Weather Icons

Wind



UKMO BOTH X Which ensemble products have been used to determine the likelihood and forecast? ECWMF

Regions	12-15hr s	15-18 hrs	18-21 hrs	21-24 hrs
Diffa	■ partly cloudy	slight/moderate rain	slight/moderate rain	slight/moderate rain
Zinder	■ Partly cloudy	slight/moderate rain	slight/moderate rain	slight/moderate rain
Maradi	Partly cloudy	slight/moderate rain	slight/moderate rain	slight/moderate rain
Tahoua	partly cloudy	slight/moderate rain	slight/moderate rain	slight/moderate rain
Dosso Niamey Tillaberi	slight/moderate rain	slight/moderate rain	slight/moderate rain	slight/moderate rain

Summary of 12-24 hour forecast

A system currently located over Air shows signs of intensifying to produce some heavy rains over Agadez and its environs.

